

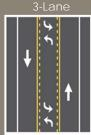


Alternative Development

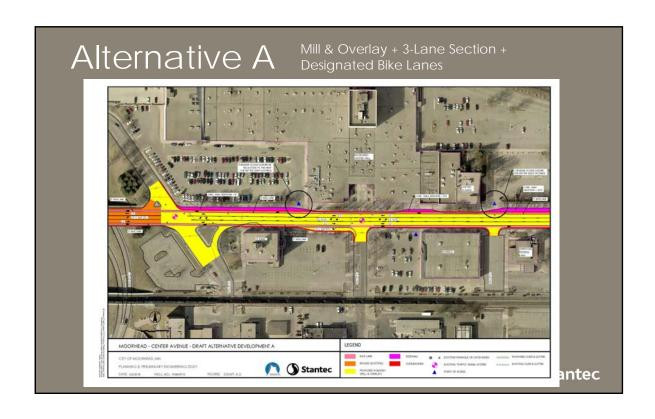
- Developed 4 Base Alternatives & 2 Additive Alternatives
- All Alternatives fix project need for existing pavement issues
- Alternatives respond to needs assessment
- Alternative D was recently added

WHAT IS RIGHT FOR CENTER AVENUE?

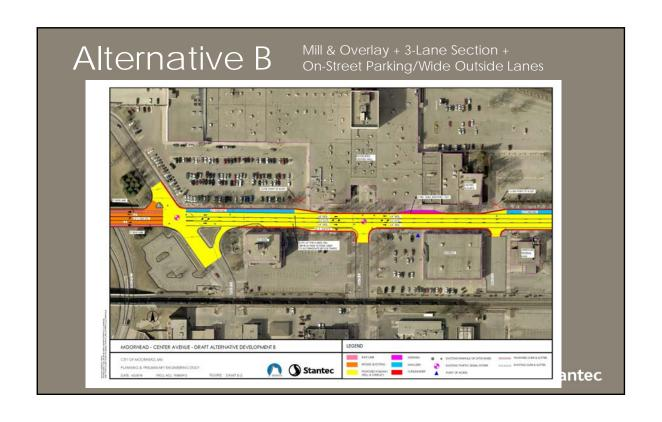
4-Lane





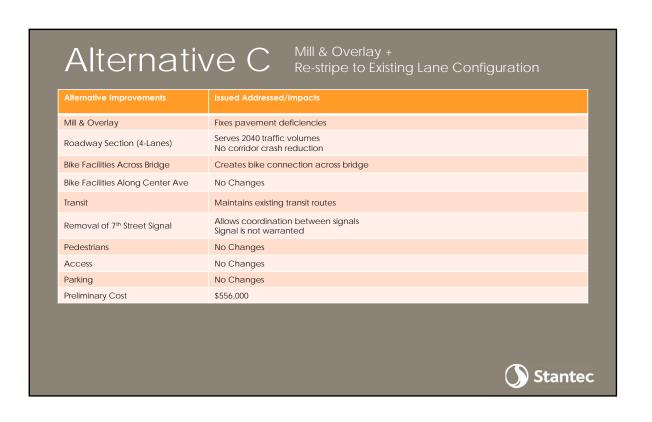


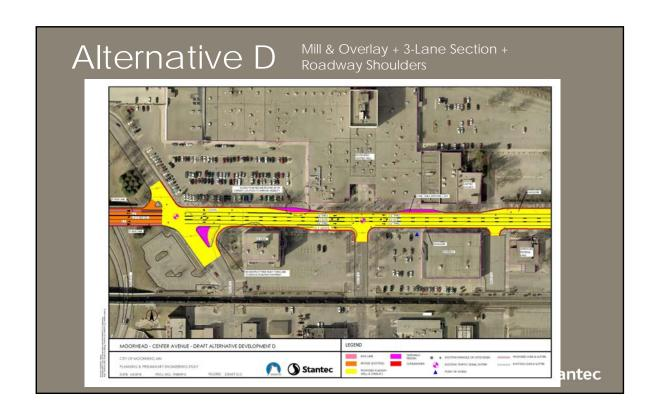
Alternative Improvements	Issued Addressed/Impacts
MAIII O Occarilace	Fixes pavement deficiencies
Mill & Overlay Roadway Section (3-Lanes)	Serves 2040 traffic volumes Eliminates alignment shifts Estimated corridor crash reduction of 24% Removes 4 Trees
Bike Facilities Across Bridge	Creates bike connection across bridge
Bike Facilities Along Center Ave	Provides on-street dedicated bicycle facilities
Transit	Removes transit pullout per request Maintains existing transit routes Creates vehicle delays when bus is stopped
Removal of 7 th Street Signal	Allows coordination between signals Signal is not warranted
Pedestrians	Removes conflict between bikes and peds Improves ADA compliance
Access	Options to do nothing, relocate or close accesses
Parking	No Changes
Preliminary Cost	\$975,000



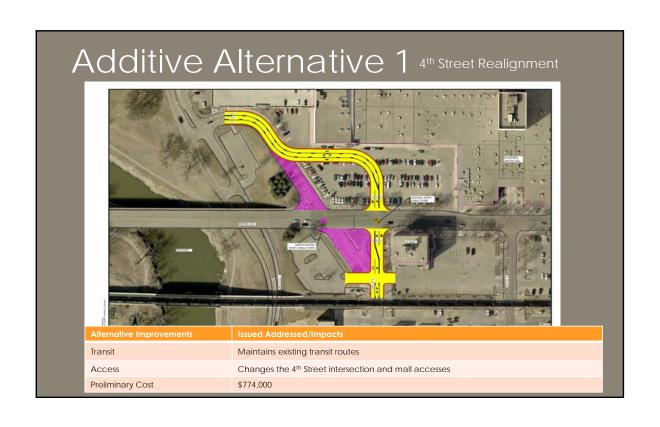
Alternative Improvements	Issued Addressed/Impacts
Mill & Overlay	Fixes pavement deficiencies
Roadway Section (3-Lanes)	Serves 2040 traffic volumes Eliminates alignment shifts Estimated corridor crash reduction of 24% Removes 4 trees
Bike Facilities Across Center Bridge	Creates bike connection across bridge
Bike Facilities Along Center Ave	Provides wide outside lane for bicycles
Transit	Removes transit pullout per request Maintains existing transit routes Creates vehicle delays when bus is stopped
Removal of 7 th Street Signal	Allows coordination between signals Signal is not warranted
Pedestrians	Removes conflict between bikes and peds Improves ADA compliance
Access	Options to do nothing, relocate or close accesses
Parking	Adds on-street parking
Preliminary Cost	\$816,000







Alternative D Mill & Overlay + 3-Lane Section + Roadway Shoulders		
Alternative Improvements	Issued Addressed/Impacts	
Mill & Overlay	Fixes pavement deficiencies	
Roadway Section (3-Lanes)	Serves 2040 traffic volumes Eliminates alignment shifts Estimated corridor crash reduction of 24% Removes 4 trees	
Bike Facilities Across Bridge	Creates bike connection across bridge	
Bike Facilities Along Center Ave	No Changes	
Transit	Removes transit pullout per request Maintains existing transit routes Creates vehicle delays when bus is stopped	
Removal of 7 th Street Signal	Allows coordination between signals Signal is not warranted	
Pedestrians	Sidewalk improvements Improves ADA compliance	
Access	Consideration to Reconstruct Thai Orchid Access in its Current Location	
Parking	No Changes	
Preliminary Cost	\$948,000	



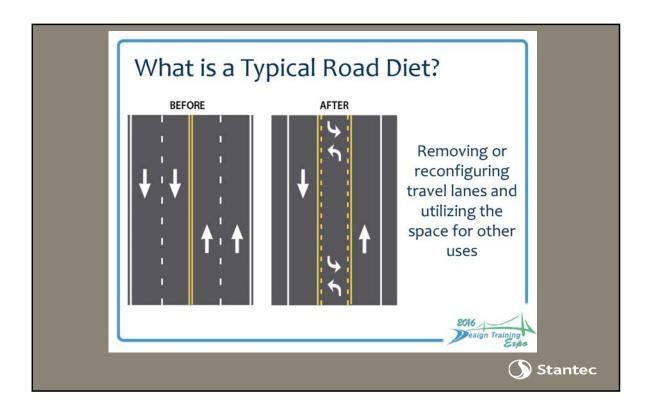
FHWA Road Diet Facts

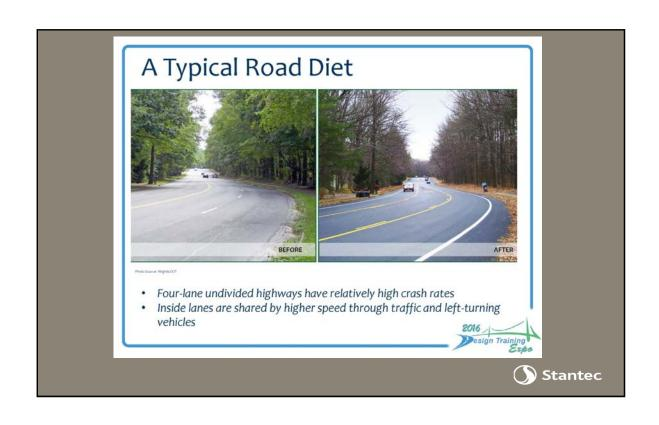
- FHWA = Federal Highway Administration
 - Agency within the U.S. Department of Transportation
 - Support State and local governments in the design, construction, and maintenance of the Nation's highway system
 - Is responsible for ensuring that America's roads and highways are among the safest and most technologically sound in the world.

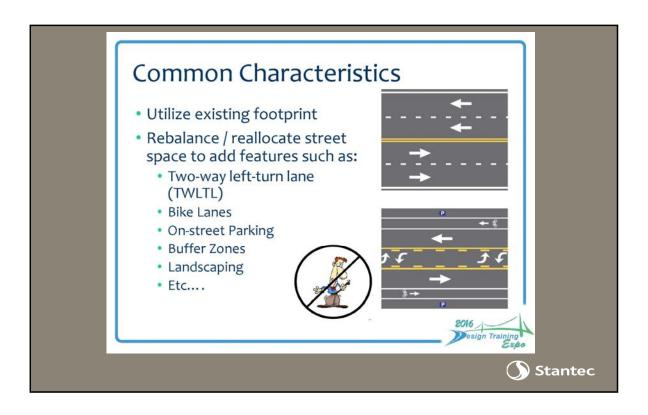





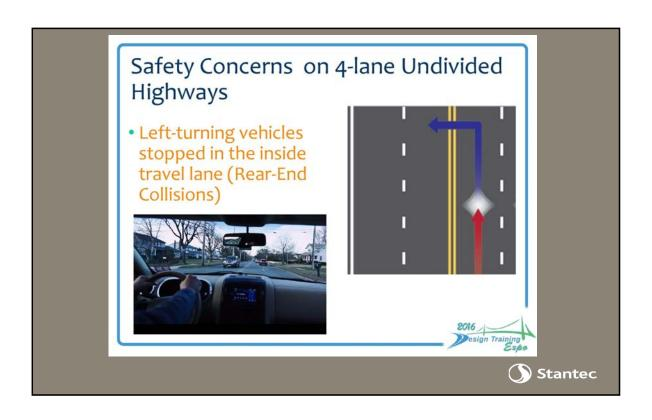




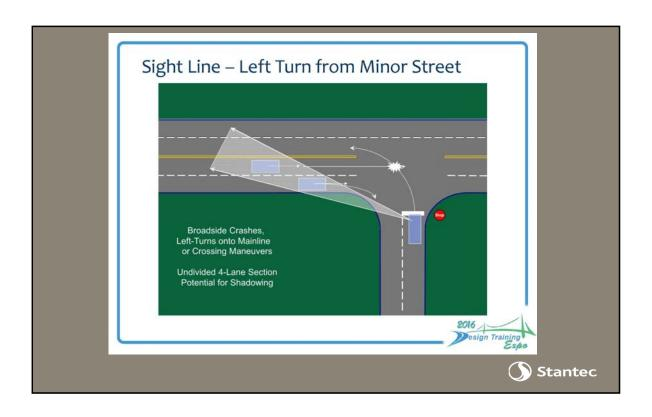


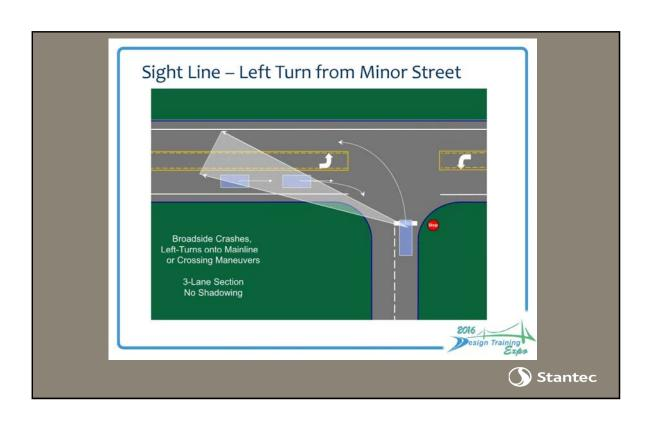






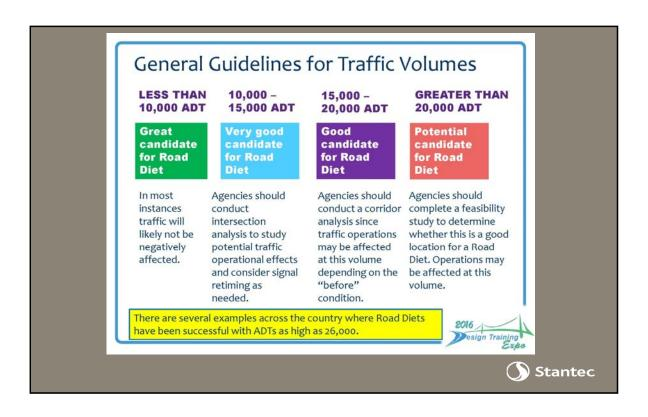





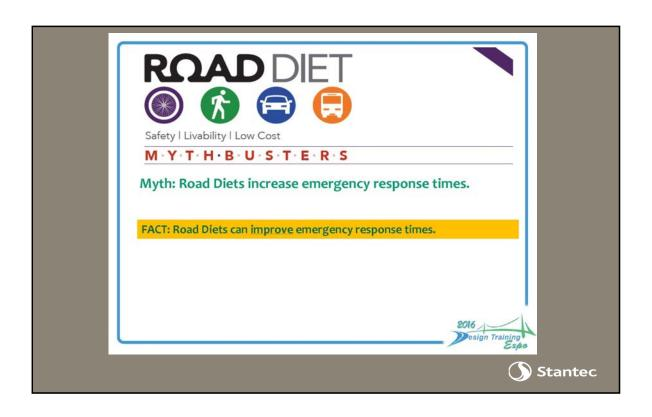


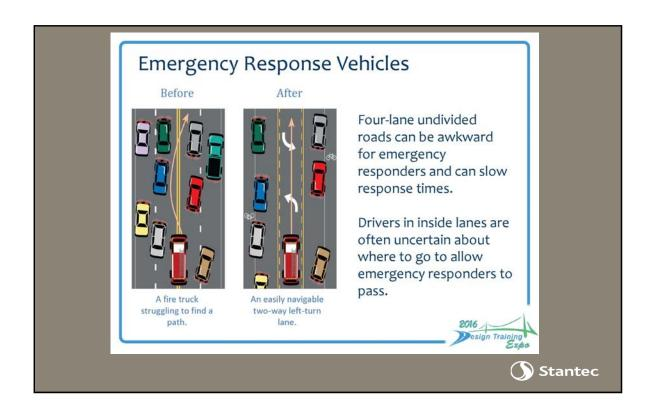




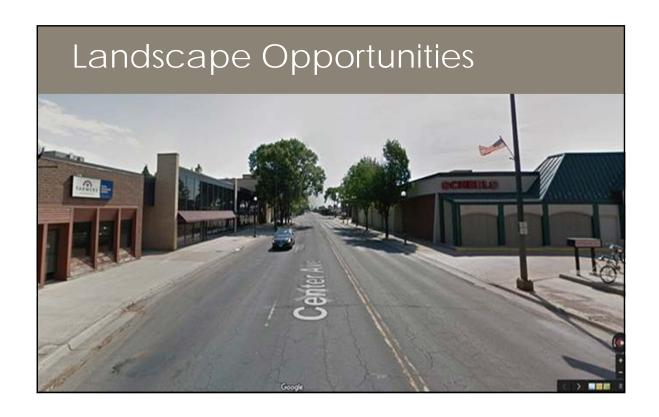







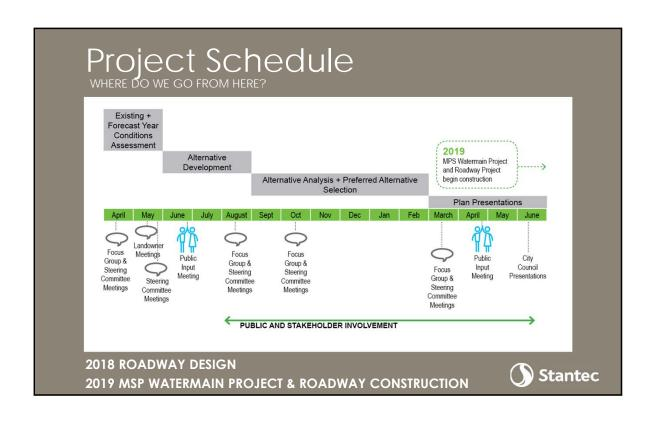














Questions or Comments?



Special Assessments

Special Assessments

- Uniform rates City-wide based on type of project
- Primary benefit rate: \$25 per adjusted front foot
 - Applied to properties that front on a local street or have direct access to a minor arterial or collector street
- Secondary benefit rate: \$500 per 0.25 acre
 - Minimum \$500
 - Applied to minor arterial & collector streets that provide service to a larger area
 - Every property is included in the assessment district for one N-S & one E-W minor arterial or collector street







