

Topics

- Post-2009 flood mitigation summary
- Process to develop updated plan ("37 foot plan")
- "37 foot plan"
 - Acquisitions
 - Projects
 - Priorities
 - Funding

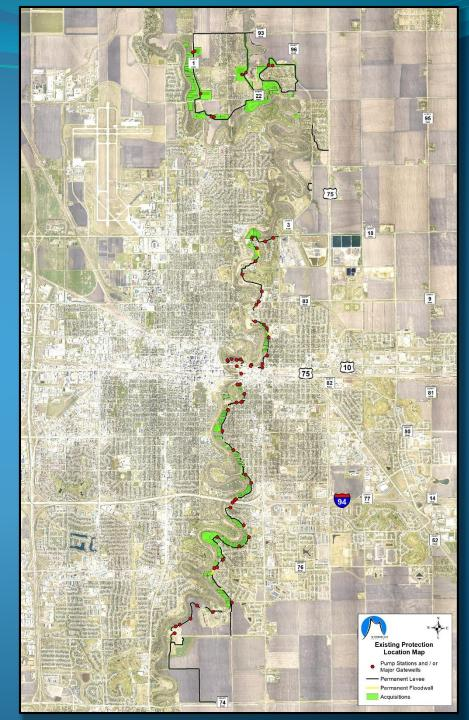


Post-2009 City Project Summary		
Voluntary acquisitions	251	
Easements	67	
Levees/floodwalls (miles)	12.1	
Removable floodwall closures	5	
Stormwater pump stations	19	
Stormwater gates	78	
Sanitary pump station upgrades	5	

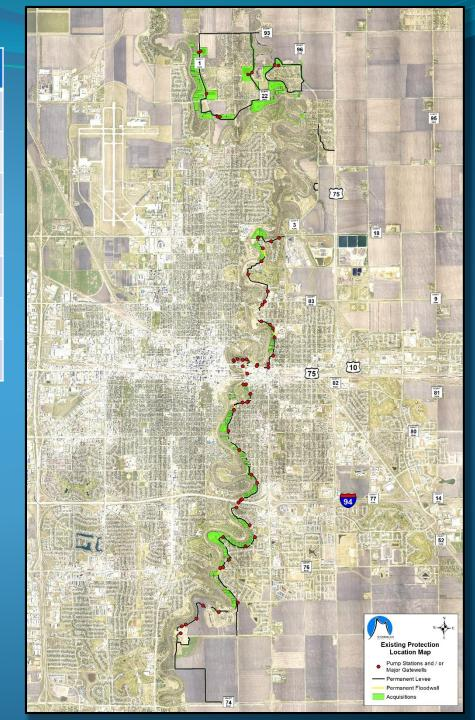
Projects constrained by:

- Declined voluntary acquisitions
- FEMA deed restricted properties
- Riverbank (geotechnical) stability





Property acquisitions 95 Easements 24 Levees/floodwalls (miles) 6.1 Road closures 1 Stormwater pump stations 5 Stormwater gates 4 Sanitary pump station upgrades 1

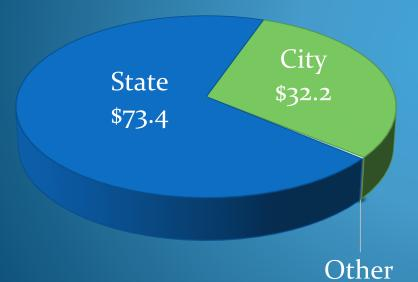




Total: \$105.9M

(City Projects)

Funding Sources (\$M)



\$0.3

Project Costs (\$M)





FEMA Accreditation

Area	# of Parcels	# of Structures	Date
Horn Park	117	87	8-14-15
Woodlawn Park	37	35	6-10-16
Country Club	45	7	11-11-16
50 th Ave S	55	0	Pending
Riverview/ River Oaks Circle	176	17	*
Brentwood	102	36	11-12-13
Oakport West Levee Area	177	165	6-15-18
Total	533	330	

*Additional acquisition & construction needed



- As part of the Governor's Task Force, City was tasked with developing a plan for a 100-year flood stage of 37 feet
- Review of previous plan
 - Council update on August 28, 2017
 - Previous plan developed without specific consideration of FM Diversion project <u>BUT</u>
 - All previous acquisitions & projects were consistent with FM Diversion
 - Necessary for a 100-year flood with FM Diversion <u>OR</u>
 - Provided enhanced protection with FM Diversion (e.g. greater than 100-year) <u>AND</u>
 - All provided interim protection

- Conceptual "37 foot plan" developed in late 2017
- Conceptual "37 foot plan" has been refined & revised to produce the currently proposed plan
 - Assumes FM Diversion proceeds
 - All levees and/or floodwalls will be constructed to top elevation of 44 feet river stage
 - Consistent with previous projects
 - Provides interim protection until FM Diversion complete
 - Provides greater than 100-year protection after FM Diversion complete



- "37 foot plan" included in the FM Diversion Project Plan B documents:
 - USACE Supplemental EA
 - DNR Supplemental EIS
- Changes from previous (August 2017) plan
 - Removed 1 project (Tessa Terrace levee)
 - Removed proposed acquisition of 23 properties with higher ground elevations



- Key parameters:
 - 100-year stage: 37 feet
 - Required freeboard: 2.5 feet
 - Less than typical 3-4 feet normally required by FEMA
- Consideration for acquisitions & projects necessary for 37 + 2.5 feet





Property Acquisition Categories

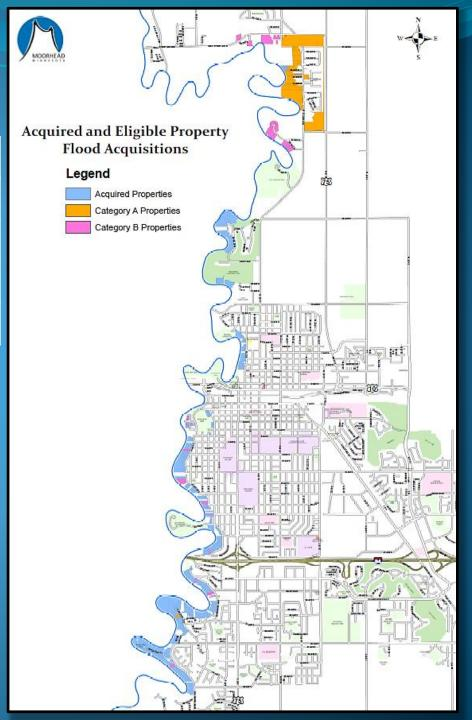
- Category A for river stage 37 + 2.5 feet:
 - Provides protection to public infrastructure
 - Exception: if the only at-risk public infrastructure is the sanitary sewer system & can be mitigated with a reverse clean-out & plug
 - Provides protection to public and/or private property off riverfront
 - Maintains vehicular access to public and/or private property off riverfront
- Category B for river stage 37 + 2.5 feet:
 - Any riverfront property at risk of flooding not in Category A
- Category C for river stage 44 feet:
 - Properties not in A or B but needed to complete 44-foot line of protection
 - Removed from revised plan

MOORHEAD

Properties Eligible for Acquisition:

Category	#	\$
Α	27	\$14,138,400
В	41	\$11,637,040
С	23	\$0
Total A & B	68	\$25,775,440

10 Category A appraisals complete





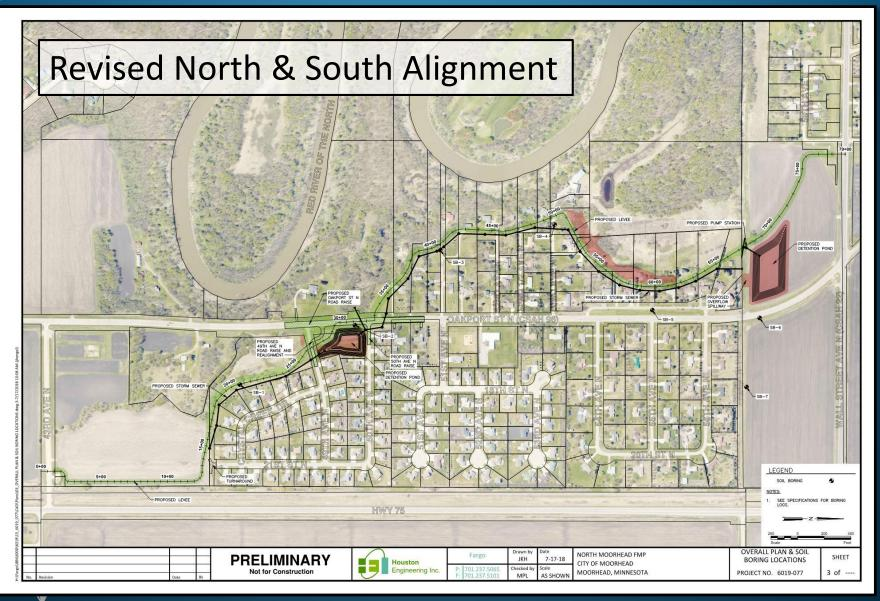
Projects:

Remaining Projects	Construction Costs	
North Moorhead	\$6,000,000	
Riverview Circle Levee & 40 Ave S Road Raise	\$900,000	
Sanitary Lift Station #2	\$1,000,000	
1 st Ave N Levee/Floodwall	\$1,020,000	
Stormwater Lift Stations	\$1,700,000	

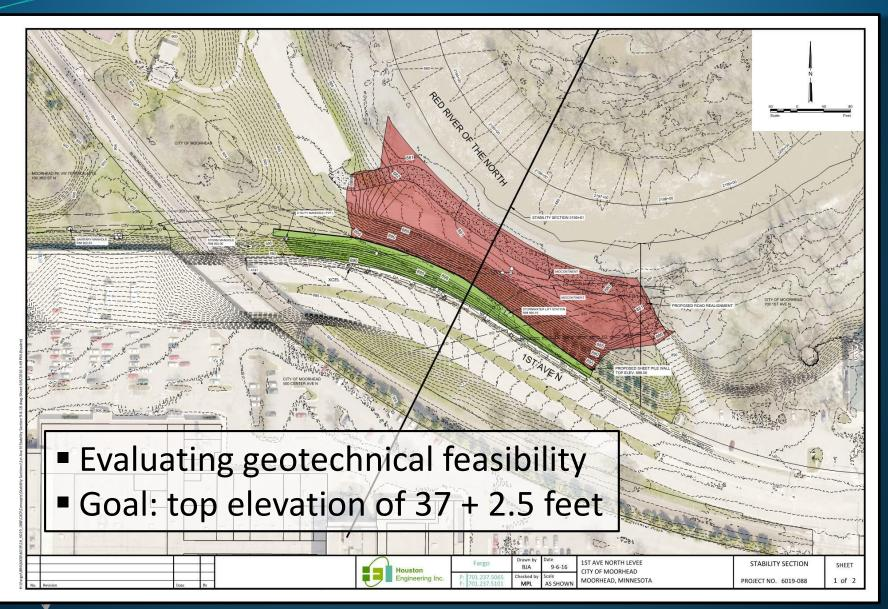




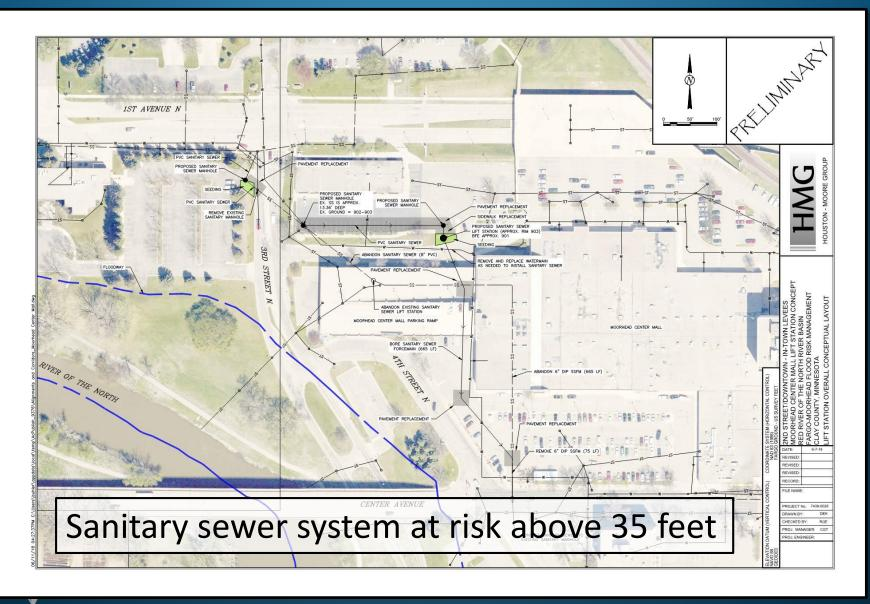
North Moorhead Project



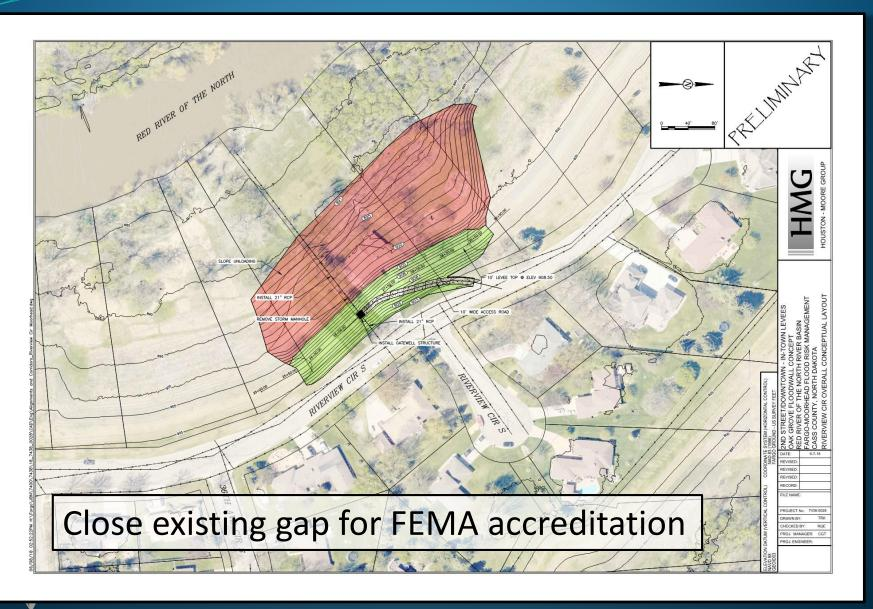
1 Ave N Project



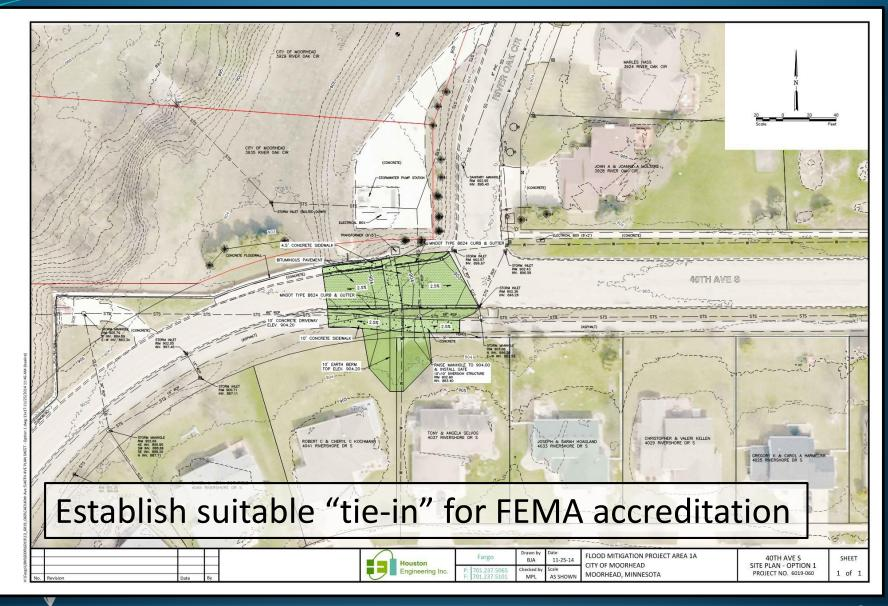
Sanitary Lift Station #2



Riverview Circle Project



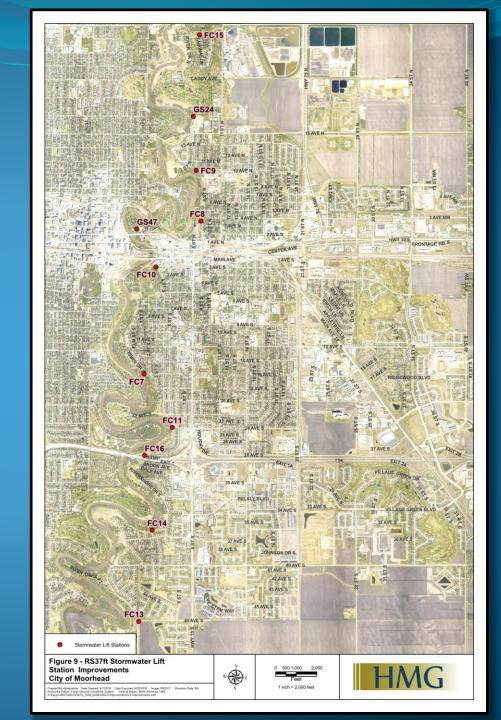
40 Ave S Road Raise



Flood Control Lift Stations

- Review 9 PTO pump stations (manual operation) for conversion to electrical power (automatic operation)
- Review 2 existing gate structures to determine if automatic pumping would be appropriate





Proposed Priorities

	Acquisitions & Projects	Total Costs
1	North Moorhead Project & Category A (26)	\$19,273,800
2	Riverview Circle Levee & 40 Ave S Road Raise & Category A (1)	\$1,764,600
3	Sanitary Lift Station #2	\$1,000,000
4	Category B Acquisitions	\$11,637,040
	1 st Ave N Levee/Floodwall	\$1,020,000
	Stormwater Lift Stations	\$1,700,000
7	otal Estimated Acquisition and Construction Costs	\$36,395,440
	Engineering and Administration Costs (10%)	\$3,639,544
	Total Estimated Cost	\$40,034,984

DNR FDR Grant History

Grant #	Amend #	Effective Date	Grant Amount	Local Match
B30914/3000000599	0	07-21-09	\$8,000,000	\$8,124,146
	1	04-23-10	\$15,000,000	
	2	11-15-10	\$3,000,000	
	3	2-10-11	\$3,000,000	
	4	11-02-11	\$12,000,000	\$4,292,298
	5	01-27-12	\$4,500,000	
	6	08-16-12	\$11,500,000	
	7	09-20-13	\$7,000,000	
	8	10-03-14	\$7,200,000	
56371/3000031263	0	12-17-12	\$1,000,000	\$1,000,000
63810/3000039375	0	06-25-13	\$500,000	\$500,000
30882/3000121702	0	09-05-17	\$300,000	\$300,000
	1	04-11-18	\$383,000	\$383,000

Funding

- DNR Flood Damage Reduction Grants
 - 2018 Legislative Request: \$12,837,000
 - 2018 Grant: TBD
 - Local match requirement: TBD
- City funds
 - Approximately \$1M available, but committed
 - Optimal flexibility provided with a reserve of local funds
- City Council resolution required to request funds



